First Reading:_____ Second Reading:_____

MR-2014-074 Carrington Montague

ORDINANCE NO.

AN ORDINANCE CLOSING AND ABANDONING PART OF THE UNNUMBERED BLOCK OF GRACE STREET BEGINNING AT NORTH CREST ROAD AND GOING NORTH APPROXIMATELY 203.19 FEET AND ENDING AT THE SOUTHERNMOST EDGE OF THE PREVIOUS CLOSURE APPROVED BY ORDINANCE NO. 9336, SUBJECT TO CERTAIN CONDITIONS.

SECTION 1. BE IT ORDAINED BY THE CITY COUNCIL OF THE CITY OF

CHATTANOOGA, TENNESSEE, That part of the unnumbered block of Grace Street beginning

at North Crest Road and going north approximately 203.19 feet and ending at the southernmost

edge of the previous closure approved by Ordinance No. 9336, more particularly described

herein, and as shown on the maps attached hereto and made a part hereof by reference, be and

are hereby closed and abandoned:

Abandonment of part of the unnumbered block of Grace Street beginning at North Crest Road and going north approximately 203.19 feet and ending at the southernmost edge of the previous closure approved in Ordinance 9336. Tax Map Nos. 137H-G-026, 027, 028, 029 & 029.01 and 139H-H-011, 012, & 013.

SECTION 2. BE IT FURTHER ORDAINED, That this abandonment shall be subject to

the recommendation of the Planning Commission and subject to the retention of a full-width utility easement for the said utility. SECTION 3. BE IT FURTHER ORDAINED, That this Ordinance shall take effect two

(2) weeks from and after its passage.

Passed on second and final reading:_____

CHAIRPERSON

APPROVED:____ DISAPPROVED:____

MAYOR

/mem

		ALANTA OPPORT	NOO
City of Chattanoog	Ja	SEA SEA	L C
			•
Resolution Request Form			
(This form is only required for resolutions re-	quiring expenditure o	f City funds)	23
		Set of the	NGL
Date: January 12, 2015			
Preparer: Bert Kuyrkendall)	Department: Transportation	
		Pertanenta Transportation	
Brief Description of Purpose for Resolution	on:	Resolution Number (if approved by Counc	cil): District 9
A City Council Action is requested to appr			
part of the unnumbered block of Grace St			
and ending at the southernmost edge of the 027,028, 029 and 029.01 and 139H-H-012			
No. MR 2014-074.	1, 012 and 015 as si	iown on the attached map. As re	lerenced in Case
RECOMMENDATION IS FOR APPROVA	L WITH CONDITIO	NS.	
Name of Vendor/Contractor/Grant, etc.	N/A	New Contract/Project? (Yes or No)	N/A
Total project cost \$_	N/A	Funds Budgeted? (YES or NO)	N/A
Total City of Chattanooga Portion	N/A	Provide <u>Fund</u>	N/A
City Amount Funded \$	N/A	Provide <u>Cost Center</u>	N/A
New City Funding Required	N/A	Proposed Funding Source if not budgeted	N/A
City's Match Percentage %_	N/A	Grant Period (if applicable)	N/A
List all other funding sources and amount	for each contributo		
Amount(s)	1	Grantor(s)	
	-		
	-		
\$	-		
Agency Grant Number			
CFDA Number if known			
Other comments: (Include contingency amount	contractor and othe	r information useful in proparing recel	ution)
outer comments, (include contingency amount		r mormation userul in preparing resol	
			I
		Amore and have	
		Approved by:	
Reviewed by: FINANCE OFFICE Please submit completed form to @budget, City Al	ttorney and City Financ		IAL/ADMINISTRATOR
	, and any finitum		

Memorandum

- To: Brandon Sutton ^{BS} From: Ed Bowen
- cc: Bertran Kuyrkendall; Brent Derrick
- **Date:** January 7, 2015
- Re: Carrington Montague Case No. MR 2014-074 Unnumbered Block of Grace Street (District 9)

Recommendations Regarding Abandonment Request

I have completed the review of Carrington Montague's request for abandonment of part of the unnumbered block of Grace Street beginning at North Crest Road and going north approximately 203.19 feet and ending at the southernmost edge of the previous closure approved in Ordinance 9336. Tax maps 137H-G-026, 027, 028, 029 and 029.01 and 139H-H-011, 012, and 013 as shown on the attached map. My comments are as follows:

- The subject area is approximately 203 feet in length by about 30 feet in width for an area of approximately 6,090 square feet.
- The city of Chattanooga has no sanitary sewer infrastructure in the subject portion of the unopened alley.
- The Chattanooga Transportation Department does not object to the abandonment.
- Tennesee American Water Company objects to the abandonment.
- The Planning Commission recommends approval of this closure.

Therefore, I recommend the following: The request for abandonment of said portion of right-of-way is approved with these conditions:

- The recommendation of the Planning Commission be followed.
- Subject to the retention of a full-width utility easement for the said utility.

WO#135264

Chattanooga-Hamilton County Regional Planning Agency

CLOSURE/ABANDONMENT APPLICATION FORM

CASE NUMBER:	MR 2	MR 2014-074		Date	Date Submitted: 07-07-2014			
(Sections 1-6	pelow to be	e filled out by	Applicant- RF	PA staff w	ill assist, if ne	eded)		
1 Applicant Request	(Mandat	ory Referral pe	er TCA 13-4-1	.04)				
Closure/Abandonment	Alle	y x	Street	S	ewer	Other		
	Name o	of Street or Rig	ht-Of-Way: 0	Grace Stre	et			
	Ope	en x	Unopened	Len	gth/Width: 2	03.19 x 30		
	Beginni	Beginning: At North Crest Road going North 203.19' + or -						
	Ending: #9336	Ending: at the previous closure in case number 1989-224, Ordinance						
2 Property Information								
Property Address:	Unnum Road	Unnumbered block of Grace Street off of the 600 block of North Crest Road						
Property Tax Map								
Number(s):	137H-G	-026, 027, 028	8, 029 & 029.	01 139H-H	H-011, 012, 8	k 013		
3 Proposed Development								
Reason for Request and/or	·							
Proposed Use:	Under d	ontract with T	rust for Publ	ic Land fo	r Public Park			
4 Site Characteristics	_							
Current Zoning:	R-1							
Current Use:	Vacant							
Adjacent Uses:	Residen	tial & Vacant						
5 Applicant Information	the state of a		1			(1		
All communication will be v requires a letter from the p application on his/her beha	property ov alf.		ning that the	applicant	has permiss	ion to file this		
All communication will be v requires a letter from the p	property ov alf. Je	vner(s) confirr	ning that the Address: 63	applicant 2 West Br	: has permiss row Road, P/	ion to file this O Box 108		
All communication will be v requires a letter from the p application on his/her beha Name: Carrington Montagu Check one: City: Lookout Stat	property ov alf. Je		ning that the Address: 63 owner	applicant 2 West Br I am	has permiss	ion to file this O Box 108 perty owner		
All communication will be v requires a letter from the p application on his/her beha Name: Carrington Montagu Check one: City: Lookout Mountain	oroperty ov alf. Je X am	vner(s) confirr the property	ning that the Address: 63 owner 7350	applicant 2 West Br I am	has permiss ow Road, P/ not the prop nont50@cor	ion to file this O Box 108 perty owner		
All communication will be v requires a letter from the p application on his/her beha Name: Carrington Montagu Check one: City: Lookout Mountain Phone 1: 423-825-1470	oroperty ov alf. Je X 1 am e: TN Phone 2:	vner(s) confirr the property Zip Code: 3	ning that the Address: 63 owner	applicant 2 West Br I am	: has permiss row Road, P/ not the prop	ion to file this O Box 108 perty owner		
All communication will be v requires a letter from the p application on his/her beha Name: Carrington Montagu Check one: City: Lookout Mountain Phone 1: 423-825-1470	oroperty ov alf. Je X 1 am e: TN Phone 2:	vner(s) confirr the property Zip Code: 3	ning that the Address: 63 owner 7350 Phone 3:	applicant 2 West Br I am	has permiss ow Road, P/ not the prop nont50@cor	ion to file this O Box 108 perty owner		
All communication will be v requires a letter from the p application on his/her beha Name: Carrington Montagu Check one: City: Lookout Stat Mountain Phone 1: 423-825-1470 F 6 Property Owner Informa Name: Same	oroperty ov alf. Je X 1 am e: TN Phone 2:	vner(s) confirr the property Zip Code: 3	ning that the Address: 63 owner 7350	applicant 2 West Br I am	has permiss ow Road, P/ not the prop nont50@cor	ion to file this O Box 108 perty owner		
All communication will be v requires a letter from the p application on his/her beha Name: Carrington Montagu Check one: City: Lookout Stat Mountain Phone 1: 423-825-1470 F 6 Property Owner Informa Name: Same Address:	oroperty ov alf. Je X 1 am e: TN Phone 2:	vner(s) confirr the property Zip Code: 3	ning that the Address: 63 owner 7350 Phone 3:	applicant 2 West Br I am	has permiss ow Road, P/ not the prop nont50@cor	ion to file this O Box 108 perty owner		
All communication will be v requires a letter from the p application on his/her beha Name: Carrington Montagu Check one: City: Lookout Stat Mountain Phone 1: 423-825-1470 F 6 Property Owner Informa Name: Same Address: Office Use Only:	oroperty ov alf. Je X 1 am e: TN Phone 2:	vner(s) confirr the property Zip Code: 3	ning that the Address: 63 owner 7350 Phone 3: Phone:	applicant 2 West Br I am Email: cr	has permiss ow Road, P/ not the prop nont50@cor	ion to file this O Box 108 perty owner mcast.net		
All communication will be v requires a letter from the p application on his/her beha Name: Carrington Montagu Check one: City: Lookout Mountain Phone 1: 423-825-1470 F 6 Property Owner Informa Name: Same Address: Office Use Only: Planning District: 8B	oroperty ov alf. Je (x 1 am e: TN Phone 2: tion (if not	vner(s) confirr the property Zip Code: 3	Address: 63 owner 7350 Phone 3: Phone: Neighborho Association	applicant 2 West Br I am Email: cr	has permiss row Road, P/ not the prop nont50@cor Fax:	ion to file this O Box 108 Derty owner mcast.net		
All communication will be v requires a letter from the p application on his/her beha Name: Carrington Montagu Check one: City: Lookout Stat Mountain Phone 1: 423-825-1470 F 6 Property Owner Informa Name: Same Address: Office Use Only: Planning District: 8B Hamilton Co. Comm. District: Staff Rec: PC Action	oroperty ov alf. 	vner(s) confirm the property Zip Code: 3 applicant) Chatt. Council	Address: 63 owner 7350 Phone 3: Phone: Neighborho Association	applicant 2 West Br I am Email: cr bod: East C	has permiss row Road, P/ not the prop nont50@cor Fax: Fax: hattanooga N	ion to file this O Box 108 Derty owner mcast.net		
All communication will be v requires a letter from the p application on his/her beha Name: Carrington Montagu Check one: City: Lookout Stat Mountain Phone 1: 423-825-1470 F 6 Property Owner Informa Name: Same Address: Office Use Only: Planning District: 8B Hamilton Co. Comm. District: Staff Rec: PC Action, Checklist	oroperty ov alf. Je (X) am e: TN Phone 2: tion (if not tion (if not	vner(s) confirm the property Zip Code: 3 applicant) Chatt. Council	Address: 63 owner 7350 Phone 3: Phone 3: Neighborhd Association District: 9 slative Action/	applicant 2 West Bi 1 am Email: cr ood: East C 0 Date/Ordin	has permiss row Road, P/ not the prop nont50@cor Fax: hattanooga N ther Municipa nance:	ion to file this O Box 108 perty owner mcast.net eighborhood		
All communication will be v requires a letter from the p application on his/her beha Name: Carrington Montagu Check one: City: Lookout Stat Mountain Phone 1: 423-825-1470 F 6 Property Owner Informa Name: Same Address: Office Use Only: Planning District: 8B Hamilton Co. Comm. District: Staff Rec: PC Action, Checklist x Application Complete x	oroperty ov alf. Je (X) am e: TN Phone 2: tion (if not tion (if not Date:	vner(s) confirm the property Zip Code: 3 applicant) Chatt. Council Legis	Address: 63 owner 7350 Phone 3: Phone 3: Phone: Neighborhd Association District: 9 slative Action/	applicant 2 West Br I am Email: cr ood: East C O Date/Ordin Proposed 3	has permiss row Road, P/ not the prop nont50@cor Fax: Fax: hattanooga N ther Municipa nance: Zoning Area w	ion to file this O Box 108 perty owner mcast.net eighborhood liity:		
All communication will be v requires a letter from the p application on his/her beha Name: Carrington Montagu Check one: City: Lookout Stat Mountain Phone 1: 423-825-1470 F 6 Property Owner Informa Name: Same Address: Office Use Only: Planning District: 8B Hamilton Co. Comm. District: . Staff Rec: PC Action, Checklist x Application Complete x Site Plan, if required	oroperty ov alf. Je (x) am e: TN Phone 2: tion (if not tion (if not Date: Ownersh Total Acr	vner(s) confirm the property Zip Code: 3 applicant) Chatt. Council Legis	Address: 63 owner 7350 Phone 3: Phone 3: Phone: Neighborho Association District: 9 slative Action/ x Map of ered:	applicant 2 West Bi 1 am Email: cr ood: East C 0 Date/Ordin	has permiss row Road, P/ not the prop nont50@cor Fax: Fax: hattanooga N ther Municipa nance: Zoning Area w	ion to file this O Box 108 perty owner mcast.net eighborhood		
All communication will be v requires a letter from the p application on his/her beha Name: Carrington Montagu Check one: City: Lookout Stat Mountain Phone 1: 423-825-1470 F 6 Property Owner Informa Name: Same Address: Office Use Only: Planning District: 8B Hamilton Co. Comm. District: Staff Rec: PC Action, Checklist x Application Complete x Site Plan, if required Deed Book(s): 10080-959, ITE2	oroperty ov alf. ue (x) am e: TN Phone 2: tion (if not tion (if not Date: Date: Ownersh Total Acr 2-8553, 735	vner(s) confirm the property Zip Code: 3 applicant) Chatt. Council Legis	Address: 63 owner 7350 Phone 3: Phone 3: Phone: Neighborhd Association District: 9 slative Action/ x Map of ered: 5, 9767-336	applicant 2 West Bi I am Email: cr ood: East C O Date/Ordin Proposed a x Deeds	has permiss row Road, P/ not the prop nont50@cor Fax: Fax: hattanooga N ther Municipa nance: Zoning Area w s x P	ion to file this O Box 108 Derty owner mcast.net eighborhood lity: rith dimensions lats, if applicable		
All communication will be v requires a letter from the p application on his/her beha Name: Carrington Montagu Check one: City: Lookout Stat Mountain Phone 1: 423-825-1470 F 6 Property Owner Informa Name: Same Address: Office Use Only: Planning District: 8B Hamilton Co. Comm. District: Staff Rec: PC Action, Checklist x Application Complete x Site Plan, if required	oroperty ov alf. ue (x) am e: TN Phone 2: tion (if not tion (if not Date: Date: Ownersh Total Acr 2-8553, 735	vner(s) confirm the property Zip Code: 3 applicant) Chatt. Council Legis	Address: 63 owner 7350 Phone 3: Phone 3: Phone: Neighborho Association District: 9 slative Action/ x Map of ered:	applicant 2 West Bi I am Email: cr ood: East C O Date/Ordin Proposed a x Deeds	has permiss w Road, P/ not the prop nont50@cor Fax: Fax: hattanooga N ther Municipa nance: Zoning Area w s x P Number o	ion to file this O Box 108 perty owner mcast.net eighborhood liity:		

MR-2014-074 City of Chattanooga August 11, 2014

RESOLUTION

to say differences as an every lip ball (2018).

Procession of the Second Science Second Science (Second Science Second Science Science

WHEREAS, Carrington Montague petitioned the Chattanooga-Hamilton County Regional Planning Commission to recommend to the Members of the City Council of the City of Chattanooga the abandonment of part of the unnumbered block of Grace Street off of the 600 block of North Crest Road.

Abandonment of part of the unnumbered block of Grace Street beginning at North Crest Road and going north approximately 203.19 feet and ending at the southernmost edge of the previous closure approved in Ordinance 9336. Tax Maps 137H-G-026, 027, 028, 029 & 029.01 and 139H-H-011, 012, & 013 as shown on the attached map.

AND WHEREAS, the Planning Commission held a public hearing on this petition on August 11, 2014,

AND WHEREAS, the Planning Commission heard and considered all statements favoring the petition,

AND WHEREAS, no one was present in opposition to the petition,

AND WHEREAS, the Planning Commission has studied the existing pattern of development.

NOW THEREFORE, BE IT RESOLVED that the Planning Commission, on August 11, 2014, recommended to the Members of the City Council of the City of Chattanooga that this petition be approved.

Respectfully submitted. John/Bridger Seofetary

Chattanooga-Hamilton County Regional Planning Agency

STAFF CASE REPORT TO PLANNING COMMISSION

Case Number:	MR-2014-074 PC Meeting Date: (08-11-14			
Applicant Request:	Mandatory referral for closure/abandonment of a portion of unopened street right-of-way				
Property Location:	Unnumbered block of Grace Street off the 600 block North Crest Road				
Property Owner:	Carrington Montague				
Applicant:	Same				
Staff Recommendation:	APPROVE				
PROJECT ANALYSIS					

RPA Land Use & Transportation Comments

Project Description

The applicant is requesting abandonment of a block of Grace Street off the 600 block North Crest Road. The applicant owns all parcels abutting the 203 feet length of right-of-way and is under contract to transfer the properties to the Trust for Public Land for a public park.

Site Description

The site is an unopened right-of-way, approximately 203 feet in length and 30 feet in width as it appears in recorded Plat Book 1, Page 40 from the early 1900's.

Zoning History

The northern section of Grace Street was closed and abandoned by case 1989-224, Ordinance 9336 in 1989.

Plans/Policies

This site is within the 2004 East Chattanooga Area Plan.

Right-of-way (ROW) Abandonment and Closure requests are reviewed using the Right-of-Way Closure and Abandonment Policy adopted by the Chattanooga-Hamilton County Regional Planning Commission in January 1997 and the City of Chattanooga (Resolution 24532) in August 2005.

Review of rights-of-way for closure is based on a tiered classification. This right-of-way is Tier 2, rightsof-way which are not currently opened or only partially opened but which provide a limited level of service to the abutting property owners or to utilities. Applications for closure and abandonment on Tier 2 rights-of-way are reviewed using the adopted review factors and according to the tenets of this policy.

The staff recommendation for this request was based on an evaluation of the following review factors:

- 1. Width of the ROW is 30 feet +/-.
- 2. Presence of or potential for the location of utilities.
- 3. Currently not open to traffic.
- 4. Limited potential for future use should the adjacent properties be combined and replatted as a single parcel.
- 5. Right-of-way is unpaved and forested.
- Adjacent properties will be landlocked unless the properties are combined and replatted as a single parcel.

Chattanooga-Hamilton County Regional Planning Agency

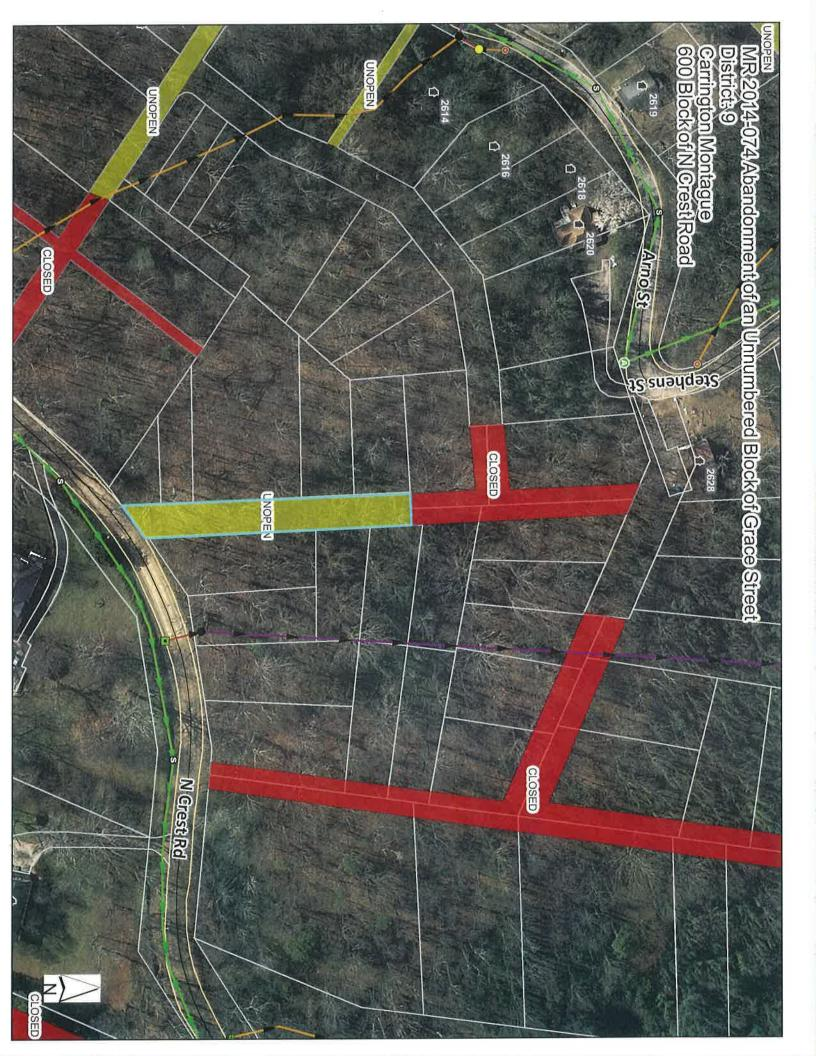
STAFF CASE REPORT TO PLANNING COMMISSION

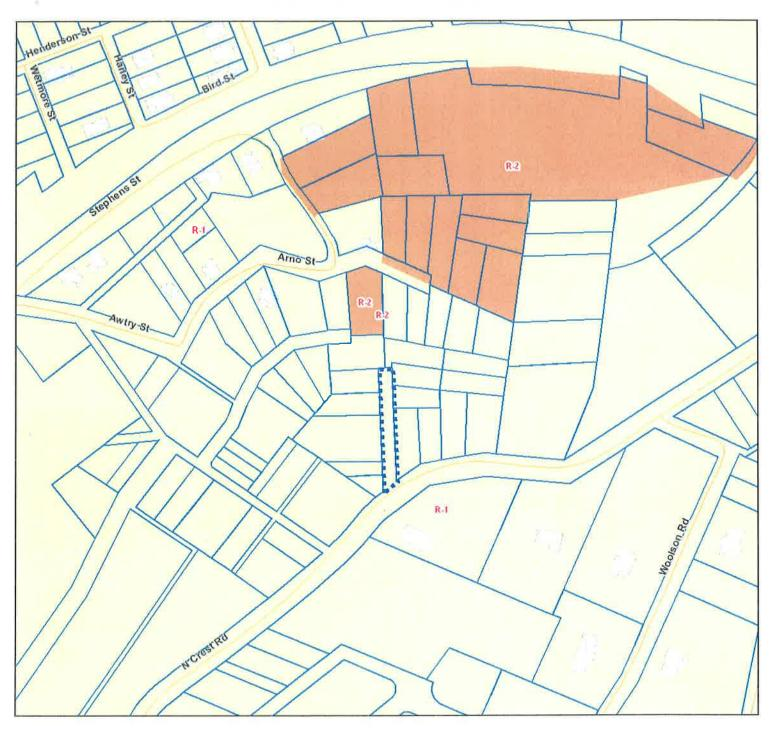
7. The applicant is applying for the closure because he is under contract to transfer the properties to the Trust for Public Land for a public park.

City Departmental Infrastructure & Operational Comments All land development projects are reviewed by City Engineering & Water Quality staff, Transportation Department staff, and the Land Development Office staff. In addition to the requirements of the City of Chattanooga Zoning Ordinance, all land development is further required to comply with current City of Chattanooga traffic regulations, building and development codes, storm water/water quality regulations, and the landscape ordinance.


RPA Summary

The Regional Planning Agency is recommending approval of the proposed closure because the right-ofway has limited potential for future use since the applicant owns all adjacent properties and is under contract to transfer the properties to the Trust for Public Land for a public park. The closure is only appropriate if all of the adjacent parcels and the right-of-way are combined and replatted as a single lot.





MR 2014-074 Abandonment of an Unnumbered Block of Grace St





MR 2014-074 Abandonment of an Unnumbered Block of Grace St

