ORDINANCE NO. 11466

AN ORDINANCE TO AMEND ORDINANCE NO. 6958, AS AMENDED, KNOWN AS THE ZONING ORDINANCE, SO AS TO REZONE A TRACT OF LAND LOCATED AT 1900 GUNBARREL ROAD, MORE PARTICULARLY DESCRIBED HEREIN, FROM R-1 RESIDENTIAL ZONE TO R-4 SPECIAL ZONE, SUBJECT TO CERTAIN CONDITIONS.

SECTION 1. BE IT ORDAINED BY THE CITY COUNCIL OF THE CITY OF CHATTANOOGA, TENNESSEE, That Ordinance No. 6958, as amended, known as the Zoning Ordinance, be and the same hereby is amended so as to rezone:

A tract of land located at 1900 Gunbarrel Road. Lot 1, SunTrust Subdivision, Plat Book 71, Page 188, ROHC, Deed Book 3838, Page 108, ROHC. Tax Map 149P-A-014.01.

from R-1 Residential Zone to R-4 Special Zone.

SECTION 2. BE IT FURTHER ORDAINED, That this rezoning shall be subject to the following conditions:

- 1. Addition of a right turn lane running along the north side of Igou Gap Road the length of the requested rezoning site, or approximately 250'+; and
 - 2. All existing easements are retained.

SECTION 3. BE IT FURTHER ORDAINED, That this Ordinance shall take effect two (2) weeks from and after its passage, as provided by law.

PASSED on Third and Fina	ii Reading	
September 16	, 2003.	S/CHAIRPERSON
		APPROVED: X DISAPPROVED:
		DATE: <u>September 19</u> , 2003
		S/
		MAYOR
		Reviewed By: s/
		David Eichenthal
AKS/pm		

CHATTANOOGA

CASE NO: 2003-0135

PC MEETING DATE: 8/11/2003

991,0250

C-2

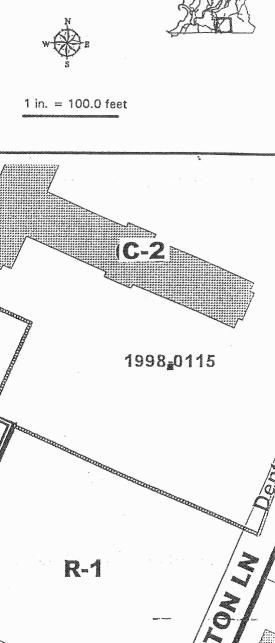
3/993<u>*</u>0079

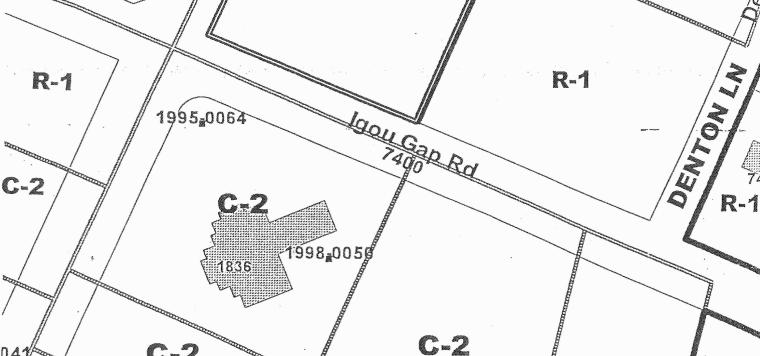
FROM:

. R-1

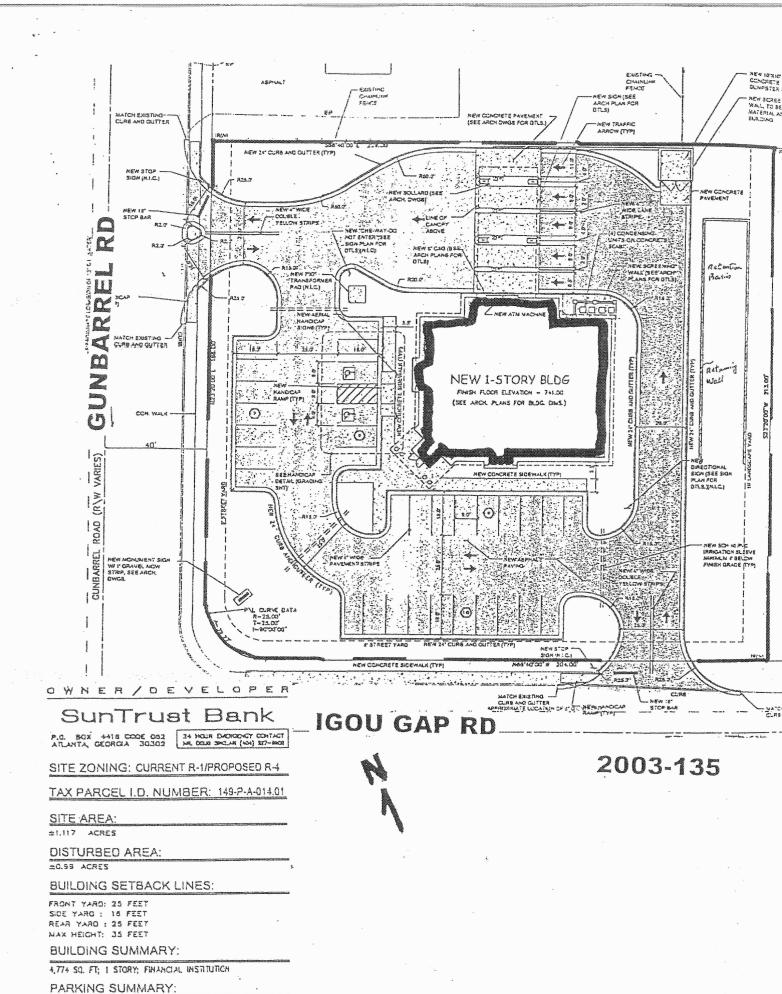
TO: R-4







PLANNING COMMISSION RECOMMENDATION FOR CASE NO. 2003-135: Approve, subject to the addition of a right turn lane running along the north side of Gunbarrel Road the length of the requested rezoning site. approximately 250 feet +



REQUIRED PROPOSED

REQUILAR PARKING: 23 30

HANDICAP FARKING: 1 2

TOTAL PARKING SPACES: 24 32

NOTE: 1 SPACE PER 200 SQ. FT.