1ST READING 3-13-01 2ND READIN. 3-20-07 INDEX NO.

> 2007-022 Paragon Development, Inc.

## ORDINANCE NO. 11946

AN ORDINANCE TO AMEND ORDINANCE NO. 6958, AS AMENDED, KNOWN AS THE ZONING ORDINANCE, SO AS TO REZONE TRACTS OF LAND LOCATED AT 6308, 6338, 6348, and 6352 GRUBB ROAD, MORE PARTICULARLY DESCRIBED HEREIN, FROM R-4 SPECIAL ZONE TO C-2 CONVENIENCE COMMERCIAL ZONE, SUBJECT TO CERTAIN CONDITIONS.

SECTION 1. BE IT ORDAINED BY THE CITY COUNCIL OF THE CITY OF CHATTANOOGA, TENNESSEE, That Ordinance No. 6958, as amended, known as the Zoning Ordinance, be and the same hereby is amended so as to rezone:

Lots 1 thru 4, Final Plat of Whitaker Woods Subdivision, Plat Book 57, Page 86, ROHC, Deed Book 8139, Page 168, ROHC. Tax Map 091P-A-005.01 thru 006.

from R-4 Special Zone to C-2 Convenience Commercial Zone.

SECTION 2. BE IT FURTHER ORDAINED, That this rezoning shall be subject to:

- 1. Conceptual site plan;
- 2. No access to Grubb Road;
- 3. 100' screening buffer from Grubb Road as shown on site plan. Landscaping to consist of 2 staggered rows of evergreen trees 15 feet on center at the bottom and top of slope to be 2-inch caliper or 6 feet tall;
- 4. Any major deviations or changes of site plan to be reviewed in conjunction with site plan for Case 2006-028 and approved by RPA staff. RPA signed copy of the final site plan for case 2006-028 and 2007-022 will accompany the case at Chattanooga City Council for final action;

- 5. All lighting directed toward the development and away from residential properties; and
- 6. Dumpster activity only from 7:00 a.m. until 7:00 p.m.

SECTION 3. BE IT FURTHER ORDAINED, That this Ordinance shall take effect two (2) weeks from and after its passage.

• •	•	J	
PASSED on Second and Final Reading			
	March 20	, 2007.	Lamofiere
			CHAIR PERSON
			APPROVED: X DISAPPROVED:
			DATE: 3/23 ,2007
			me
			MAYOR
/add			

# CHATTANOOGA - HAMILTON COUNTY REGIONAL PLANNING AGENCY

**CHATTANOOGA** 

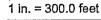
CASE NO: 2007-0022

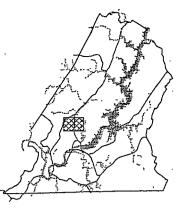
PC MEETING DATE: 2/12/2007

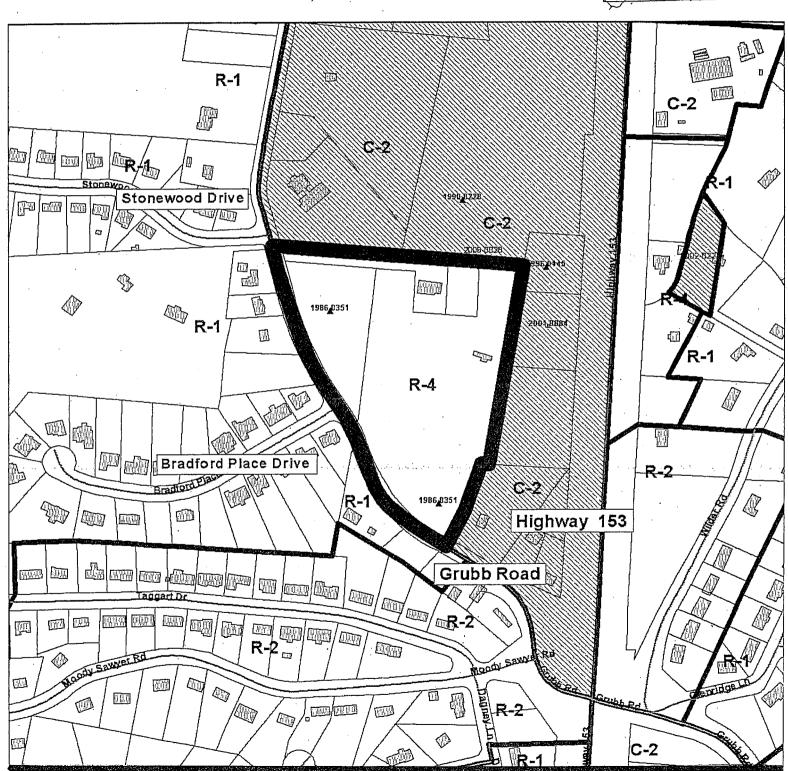
FROM: R-4 TO: C-2











PLANNING COMMISSION RECOMMENDATION FOR CASE NO. 2007-022: Approve, subject to certain conditions as listed in the Planning Commission Resolution.

 SITE ACREAGE

TOTAL SITE

59.30 AC.

2007-022

Rec. E-MAIL JAN 29 2007

# AREA TABULATION (West)

ANCHOR A—C 84,000
ANCHOR D—G 115,500
ANCHOR H—M 116,000
RETAIL SHOPS 87,500

TOTAL RETAIL 406,000
RESTAURANTS 48,000
OUT PARCEL 10,100
TOTAL GLA 464,100

### PARKING

PARKING REQUIRED (RETAIL) 5 SPACE / 1,000 SF GLA
PARKING REQUIRED (RESTAURANT) 1 SPACE / 75 SF GLA
OUT PARCÉL - SELF PARKED
TOTAL PARKING REQUIRED
PARKING PROVIDED
(OVERALL RATIO 5.57 SPACE / 1,000 SF GLA)

# Ares to be rezoned 9.25\*AC

