1ST READING	5-8-07
2ND READING	5-15-07
INDEX NO.	

2007-049 THP-Investors, Inc.

ORDINANCE NO.	11970
Otom in in control	

AN ORDINANCE TO AMEND ORDINANCE NO. 6958, AS AMENDED, KNOWN AS THE ZONING ORDINANCE, SO AS TO REZONE TRACTS OF LAND LOCATED AT 3928 AND 3952 WEBB ROAD, MORE PARTICULARLY DESCRIBED HEREIN, FROM R-1 RESIDENTIAL ZONE AND R-2 RESIDENTIAL ZONE TO R-3 RESIDENTIAL ZONE, SUBJECT TO CERTAIN CONDITIONS.

SECTION 1. BE IT ORDAINED BY THE CITY COUNCIL OF THE CITY OF CHATTANOOGA, TENNESSEE, That Ordinance No. 6958, as amended, known as the Zoning Ordinance, be and the same hereby is amended so as to rezone:

Two unplatted tracts of land located at 3928 and 3952 Webb Road being described in Deed Book 4800, Page 944, and Deed Book 4885, Page 589, ROHC. Tax Map 129B-C-007 and 008.

from R-1 Residential Zone and R-2 Residential Zone to R-3 Residential Zone.

SECTION 2. BE IT FURTHER ORDAINED, That this rezoning shall be subject to:

- 1. 11.8 dwelling units/acre maximum;
- 2. Traffic improvements to include straightening the curve on Oakwood and widening the paved surface to normal two lane width per city specifications as determined by City of Chattanooga Traffic Engineer;
  - 3. 3-story height maximum;
- 4. Install sidewalk and curb along the full length of the property fronting on Oakwood Drive and Webb Road;
- 5. Provide Type A screening (30 feet) as specified in the Zoning Ordinance along the full length of property fronting on Webb Road and Oakwood Drive and provide Type B

screening (20 feet) as specified in the Zoning Ordinance along the full length of property on the east side;

- 6. Reinstate a 75 foot buffer zone on the north side per the original restrictions recorded in Book 2175, Pages 526-528 of the Registrar's Office of Hamilton County (ROHC) and extend the buffer zone westward all the way to Webb Road. Extend the existing 6 foot chain link fence along the north side, all the way to Webb Road;
- 7. Repair and clean vegetation from the existing fence as originally specified in Book 2175, Pages 526-528;
- 8. Install pumps in any retention ponds to aerate standing water or provide drains to assure that no water will stand in any retention or detention ponds;
  - 9. Locked gated-access for emergency vehicles only onto Webb Road;
  - 10. Any conditions or issues being approved by stormwater and sewer review; and
- 11. Appropriate Drainage Impact Study to be provided by the developer and reviewed by the City Engineer.

SECTION 3. BE IT FURTHER ORDAINED, That this Ordinance shall take effect two (2) weeks from and after its passage.

PASSEI	on Second and Fi	nal Reading	
	May 15	, 2007.	LI W Z
			CHAIRPERSON
•			APPROVED: X DISAPPROVED:
1000			DATE: May 21, 2007
			) (M)
	•		MAYOR

## CHATTANOOGA - HAMILTON COUNTY REGIONAL PLANNING AGENCY

**CHATTANOOGA** 

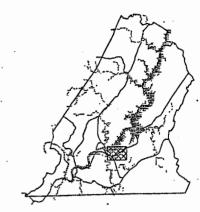
CASE NO: 2007-0049

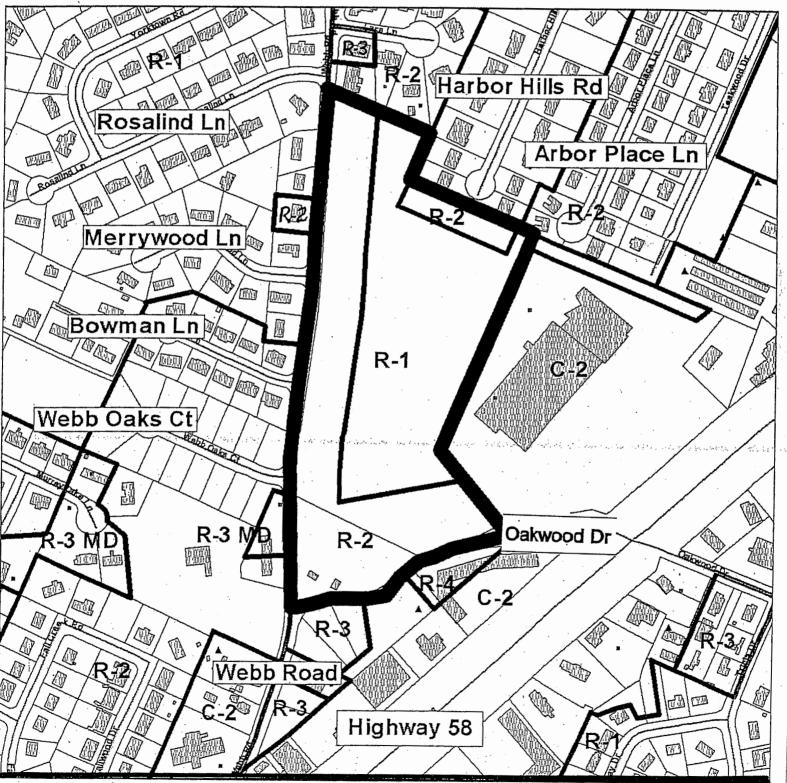
PC MEETING DATE: 4/9/2007

FROM: R-1 & R-2


TO: R-3







PLANNING COMMISSION RECOMMENDATION FOR CASE NO. 2007-049: Approve, subject to certain conditions as listed in the Planning Commission Resolution.



NI ST	C	3. L	LII	N	E	¥.	·.	S	э. Г	0	/i:	<b>V</b>	N	8	٧	2
						-				-					232	
	PLDG.	NO.		6								ø	ē	ē	38	•
	. UNIT TYPES / BLDG	ZBR	9.	8	ø	2	ē.	<u>•</u>	36	20	20	ē	9	9	154	
	TIM	딾			ē	<u>8</u>	ē	ē						٠.	40	
9CHEDNI E	NO. OF	FLOOPS	Z	1 .	\$/2	£/Z	£/£	\$/2	1/3	5/2	E/Z	E/Z	£/Z	E/Z		-
BULLDING SCHEDULE	DN 5CL		٠ ٣	· ·	ប	22	ຄວ	C4	ы	20	D3	Ð	E2	EH.	TOTAL.	The second of th
PARKING BPACEB. FARKING PACEB RECUIRED 396 FARKING PACEB RECUIRED 396 40 IBR # 128 # 118 # 236 IBR # 128 # 118 # 236 IBR # 128 # 118 # 236 IBR # 128 # 128 # 128 IBR # 128 # 128 # IBR # F # 128 IBR # 128 # 128 # IBR # F # 128 IBR # 128 # 128 # IBR # F # 128 IBR # 128 # 128 # IBR # F # 128 IBR # 128 # 128 # IBR # F # 128 IBR # 128 # 128 # IBR # F # IBR # I												• •				
PROJECT DEVELOPERI THP-NVEBTORB, NC. 2711 RIDICIÁL DEIVE RITE 2000	TITLE TO TENTERED SOID	STEVE SISSON	• BBIBBON-CCIT-NET	111111111111111111111111111111111111111	JAMES D. LEE	6618 WACONDA ROAD	HAMMIBON, IENNEBBEE 31341 (423) 661-0226		CURRENT ZONING		23			•		•

TENNESSEE

