1ST READING 10-16-67

2ND READING 10-16-67

INDEX NO.

/add

2007-160 City of Chattanooga c/o City Engineer

ORDINANCE NO. 12034

AN ORDINANCE TO CHANGE THE RIGHT-OF-WAY NAME OF AN UNOPENED PORTION OF LAKE RESORT DRIVE TO TRAILHEAD DRIVE, MORE PARTICULARLY DESCRIBED HEREIN AND AS SHOWN ON THE MAP ATTACHED HERETO AND MADE A PART HEREOF BY REFERENCE.

SECTION 1. BE IT ORDAINED BY THE CITY COUNCIL OF THE CITY OF CHATTANOOGA, TENNESSEE, That the right-of-way name of an unopened portion of Lake Resort Drive to Trailhead Drive, as shown on the map attached hereto and said right-of-way being more particularly described as follows:

Right-of-way name change for an unopened portion of Lake Resort Drive to Trailhead Drive beginning at its intersection with the south line of the Highway 153 North on-ramp at Access Road thence southwest and northwest to its intersection with the south line of the relocated portion of Lake Resort Drive. Tax Map 119G-B-002 and 119-001.

SECTION 2. BE IT FURTHER ORDAINED, That this Ordinance shall take effect two weeks from and after its passage.

| PASSED on Second and Final Reading |                        |
|------------------------------------|------------------------|
| October 16 , 2007.                 | CHAIRPERSON            |
|                                    | APPROVED: DISAPPROVED: |

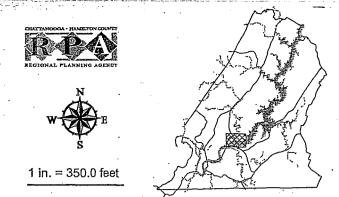
CHATTANOOGA - HAMILTON COUNTY REGIONAL PLANNING AGENCY

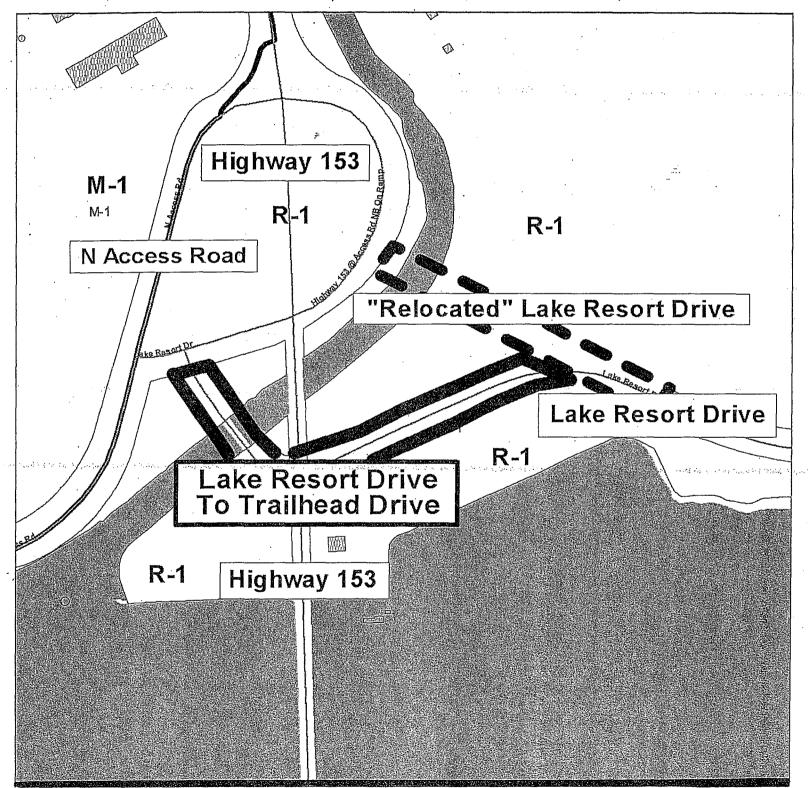
**CHATTANOOGA** 

CASE NO.: 2007-0160


PC MEETING DATE: 9/10/2007

STREET NAME CHANGE





PLANNING COMMISSION RECOMMENDATION FOR CASE NO. 2007-160: Approve



HCGIS.

Map Date: 8/8/07
Aerial Photo
Parcel lines are approximate and may not be used as survey lines.

