

MR-2008-137 Jacquelyn C. Smith

ORDINANCE NO. 12191	
---------------------	--

AN ORDINANCE CLOSING AND ABANDONING THE UNNAMED DEDICATED RIGHT-OF-WAY DESIGNATED FOR BUILDING OF CONNECTIVITY TO HEWITT LANE PER CONDITIONS OF PRIOR ORDINANCE NO. 11705 LOCATED ON THE WEST LINE OF THE 1700 BLOCK OF HOLLY OAK LANE, MORE PARTICULARLY DESCRIBED HEREIN AND AS SHOWN ON THE MAPS AND DRAWINGS ATTACHED HERETO AND MADE A PART HEREOF BY REFERENCE, SUBJECT TO CERTAIN CONDITIONS.

WHEREAS, the City Engineer and the Chattanooga-Hamilton County Regional Planning Commission have reviewed the request for abandonment of an unnamed dedicated and unbuilt right-of-way required to be built to Hewitt Lane pursuant to the conditions of Ordinance No. 11705, regarding abandonment of other platted right-of-ways within the Shady Oaks Subdivision in 2005; and

WHEREAS, the Chattanooga-Hamilton County Regional Planning Commission has recommended approval of this request for abandonment and the City Engineer can recommend approval of this request, subject to certain conditions.

SECTION 1. BE IT ORDAINED BY THE CITY COUNCIL OF THE CITY OF CHATTANOOGA, TENNESSEE, That the unnamed dedicated right-of-way designated for building of connectivity to Hewitt Lane per conditions of Ordinance No. 11705 located on the west line of the 1700 block of Holly Oak Lane be and is hereby closed and abandoned, more particularly described below and as shown on the map and drawings attached hereto and made a part hereof by reference, subject to certain conditions:

Abandonment of an unnamed dedicated right-of-way beginning on the west line of the 1700 block of Holly Oak Lane thence some 177 feet southwestwardly to the southwest corner of Lot 11, Shady Oaks Subdivision, Plat Book 84, Page 7, ROHC, subject to certain conditions set forth in Section 2 of this Ordinance. Said right-ofway separates Lot 11 from Lot 12 of said subdivision. Tax Map 159A-C-041 and 042.

SECTION 2. BE IT FURTHER ORDAINED that this closure and abandonment shall be subject to the City retaining the existing easements for the existing sanitary sewer on lot 12, and that the City, AT&T, and Tennessee-American Water Company retain an easement in the center between lots 11 and 12 for the full length and 20 feet width of this platted right-of-way for future sewer relocation and/or easements for the utilities for existing and future use.

SECTION 3. BE IT FURTHER ORDAINED, That this Ordinance shall take effect two (2) weeks from and after its passage.

(-) //	
PASSED on Second and Final Reading	
December 2 , 2008.	Linda Bennett
	CHAIRPERSON
<i>,</i>	APPROVED: DISAPPROVED:
	DATE:
	Ktury
	MAYOR
PAN/kac	

PAN/kac

PLANNING AGENCY

CHATTANOOGA

CASE NO.: 2008-0137

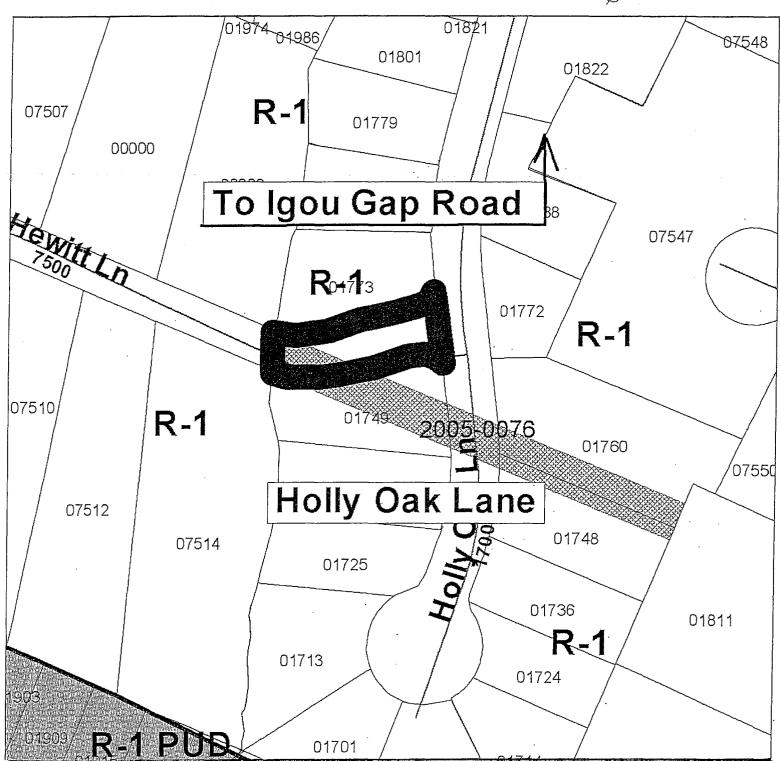
PC MEETING DATE: 8/11/2008 MR ABANDON STREET R-O-W







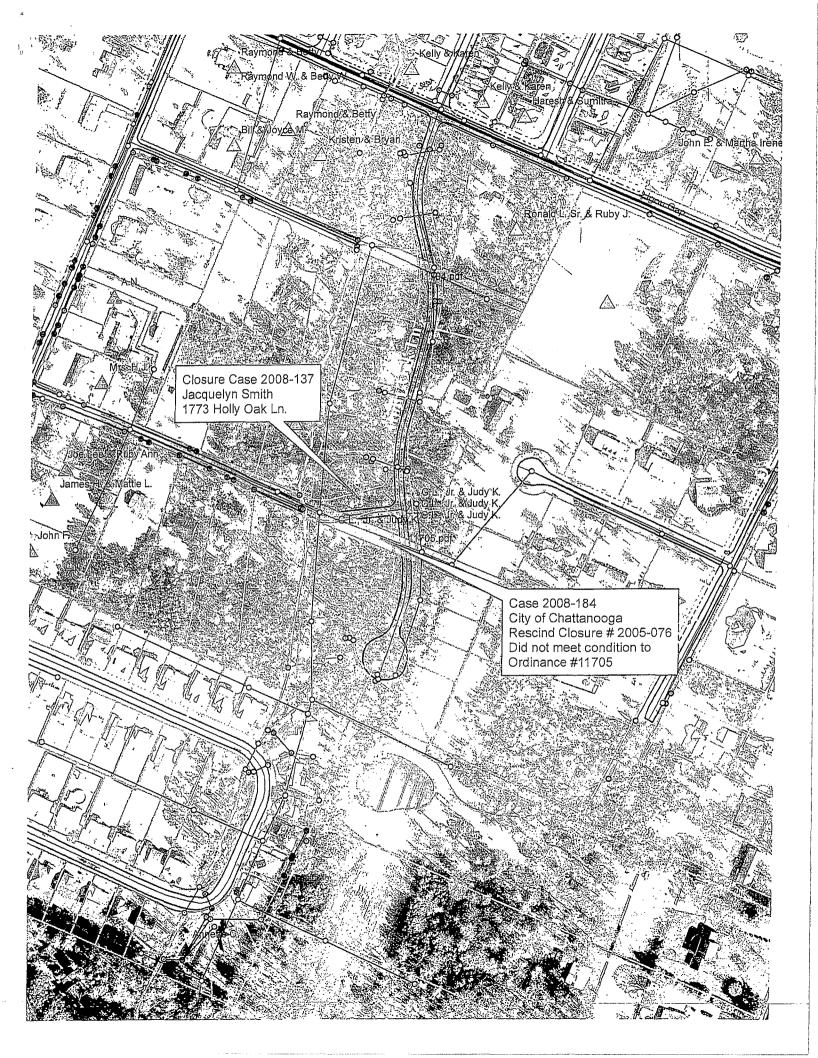






PLANNING COMMISSION RECOMMENDATION FOR CASE NO. 2008-137: Approve, subject to approval of City Engineer and all public utilities.

.01929

01700







Platted commectivity was 1773 & 17749 Holly oak dig casigm drawings. Le pario entra ente signi de la companta del companta de la companta de la companta del companta de la companta del companta de la companta del companta de la companta del c